

Mcowe to Tattersal Road Haliburton



Sales Representative





CONTACT DETAILS:

705-457-9994

🗖 info@troyausten.ca

705-455-7653

troyausten.ca









Discover your ideal retreat on this expansive 15-acre building lot just 5 minutes from Haliburton village. With 4-wheel trails weaving through the wooded landscape, privacy is assured while adventure awaits. A cleared building site and driveway offer convenience, making it easy to envision your dream home or getaway. Additionally, for added convenience while obtaining your building permit and working on construction, a trailer and outbuilding are included. Explore the endless possibilities this property holds, where nature and convenience harmonize perfectly.

TATTERSAL Road, Haliburton, Ontario K0M 1S0

Listing

Client Full **0 TATTERSAL Rd Haliburton**

Active / Land Price: **\$225,000**



Haliburton/Dysart et al/Dysart

Residential

Tax Amt/Yr: \$243/2023 Trans Type: Sale RR-5/EP Acres Range: 10-24.99 Zoning: Devel Chrg Pd: 1,319.00 Frontage: Official Plan: Lot Dimensions: 1,319 Site Plan Apprv: Lot Irregularities:

Lot Shape:

Fronting:

Information deemed reliable but not guaranteed. CoreLogic Matrix

Common Interest: Freehold/None Tax Amt/Yr: \$243/2023

West

Listing ID: 40544366

Remarks/Directions

Public Rmks: Discover your ideal retreat on this expansive 15-acre building lot just 5 minutes from Haliburton village. With

4-wheel trails weaving through the wooded landscape, privacy is assured while adventure awaits. A cleared building site and driveway offer convenience, making it easy to envision your dream home or getaway. Additionally, for added convenience while obtaining your building permit and working on construction, a trailer and outbuilding are included. Explore the endless possibilities this property holds, where nature and

convenience harmonize perfectly.

Directions: HWY-118W turn onto Harburn Road turn right on to Tattersal Road.

Exterior

Municipal Road, Year Round Road Property Access: Area Influences: Beach, Hospital, Lake/Pond, Schools

View: Open space,

Topography: Wooded/Treed

Prepared By: Troy Austen, Salesperson

Comments

Inclusions: 28' Jayco Trailer Land Information

Utilities: Sewer: None None Water Source: Water Treatment: Location: Rural

Well Testing: At Lot Line-Hydro, Cell Service Services:

Acres Clear: Acres Waste: Acres Workable:

Lot Front (Ft): 1,319.00 Lot Depth (Ft): Lot Size: 15.05 Acres

Property Information

Legal Desc: PT LT 25 CON 8 DYSART PT 1 19R5745; DYSART ET AL RR-5/EP Zoning:

Survey: Yes/ Assess Val/Year: \$34,500/2024 Hold Over Days: 391840175 Occupant Type:

Possession/Date: Flexible/ min 5% Deposit:

Brokerage Information List Date: 03/01/2024

RE/MAX Professionals North, Brokerage, Haliburton (Maple Ave) List Brokerage:

Source Board: The Lakelands Association of REALTORS®

Date Prepared: 03/01/2024 POWERED by itsorealestate.ca. All rights reserved.

Protected by copyright. All use of MLS® System data is at your own risk. Information is deemed reliable but Information Technology Systems Ontario makes no warranties or representations regarding the MLS® System data.

Municipality of Dysart et al

P.O. Box 389
135 Maple Ave
Haliburton ON K0M 1S0
(705) 457-1740
Email: tax@dysartetal.ca

TAX NOTICE

477561

Interim 2024
Billing Date January 11, 2024

Bill No.

Group Code:

DO NOT PAY - ACCOUNT ENROLLED IN PAP

Roll No. 012-000-65730-0000

Name and Address 0397

Mortgage Company

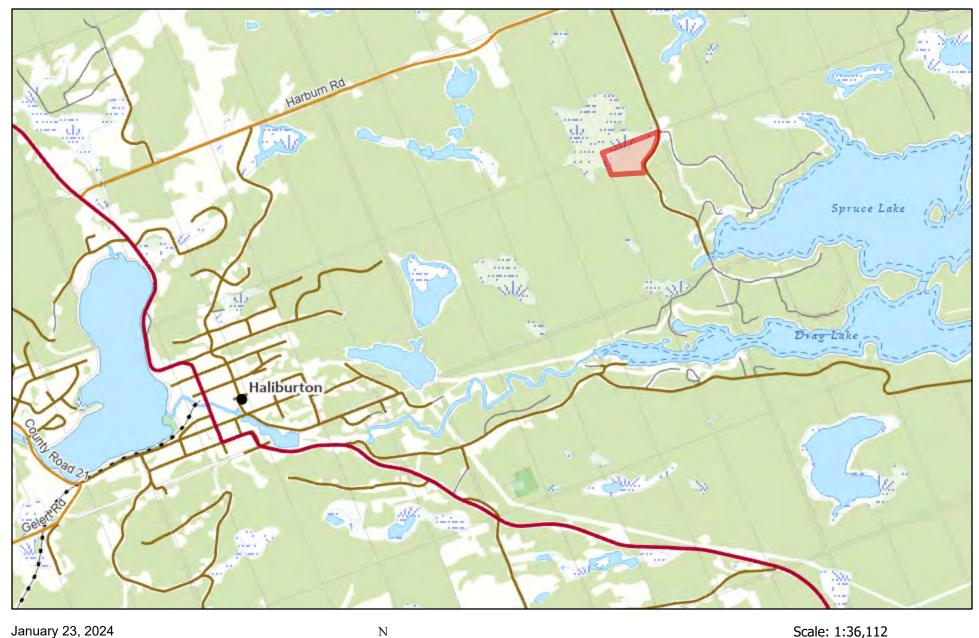
Municipal Address/Legal Description

CON 8 PT LOT 25 RP 19R5745 PART 1

Assessment			Municipal Levy		County Levy		Education Levy	
Class	Value	Class/Educ. Support	Tax Rate(%)	Amount	Tax Rate	(%) Amount	Tax Rate(%)	Amount
TFP	\$ 34,500.00	Res/Farm Tx;Full - FPubSup	0.00316071	\$ 54.52	0.0023	5833 \$ 40.68	0.00153000	\$ 26.39
		Special Charges	Ехр	Installme	nts	建设设施设施	ion Levy	\$ 26.39
By Law#	Sub Totals :	Special Charges	Ехр			The Park of the Pa	ummary	\$ 26.39 \$ 121.59 \$ 0.00 \$ 0.00 \$ 121.59 \$ 0.00

ETHERING SET STATES OF STATES AND SET STATES OF STATES O SOURCE THE PLAN PLAN ARE COMMECT AND IN ACCOMPANCE BISHOP & WILSON LTD. STANKEROM'S CERTIFICATE and work Saving Com School of the special state of the special state of the special state of the special speci HUISSBONUS 464 KOISSECHOO \$20,000 m 5_ 401 000,000 002 4140274 **** 101 107 107 107 b TAA9 170700717 E TRAM 400 - 455. 2 LHVd 70.0 **** r) C) Ρ3 I Β 14 67 11.15 77.0077 1 7914 040 2774 NO:SS3SHUS HOISSBEHOS \$440! 2541 17.4. B 188 744 DP4EE: 38 ANTH 019 040 E EZLA \$ 70 dQ = \$10 72 85 ABRA PART LOT CON. INSTRUMENT 2CVFE . I INCH + 500 LEEL SCHEDNTE THE MENSION (M. 19) A TON 21 MAIS THIS TAND TO PLAN OF MOTHER THE PLAN OF SUBDIVISION WITHIN ME ACT COUNTY OF HALIBURTON TRASYO TO GIHENWOT PART OF LOT 25, CONCESSION VIII 1007-0 7/194 31VQ

Tattersal Road, Haliburton

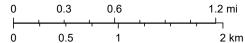


Copyright by the County of Haliburton, Minden, Ontario, 2023. This publication may not be reproduced in any form, in part or in whole, without written permission.

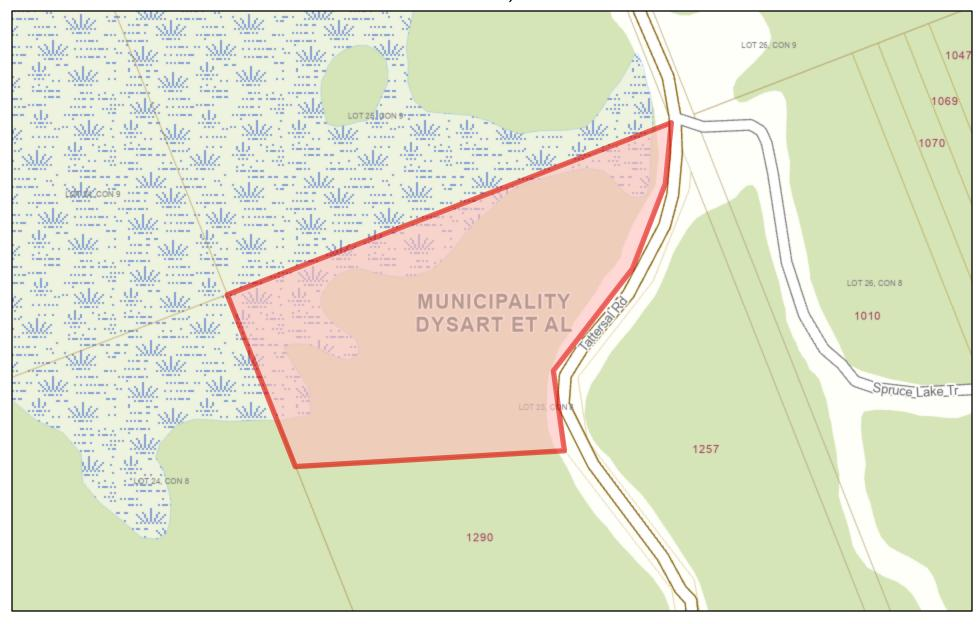
Published by the County of Haliburton, 2023.



Scale: 1:36,112 0.3 0.6 1.2



Tattersal Road, Haliburton



January 23, 2024

Copyright by the County of Haliburton, Minden, Ontario, 2023.

This publication may not be reproduced in any form, in part or in whole, without written permission.

Published by the County of Haliburton, 2023.



Scale: 1:4,514

